

Wuhan City, China

02/01/2013

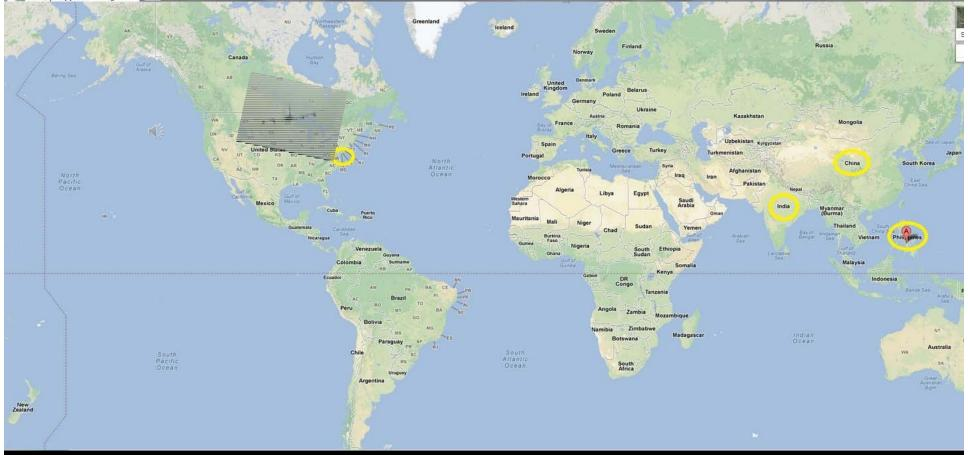
Maliwala, Haryana, India

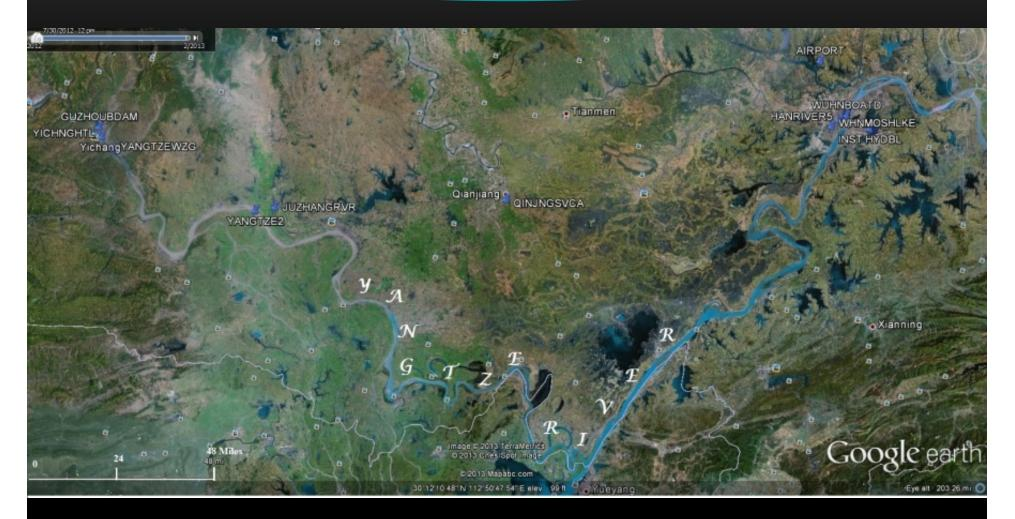
Observations by Subijoy Dutta

Iloilo Suburb, Philippines



🚺 iloilo, philippines - Google 🗙





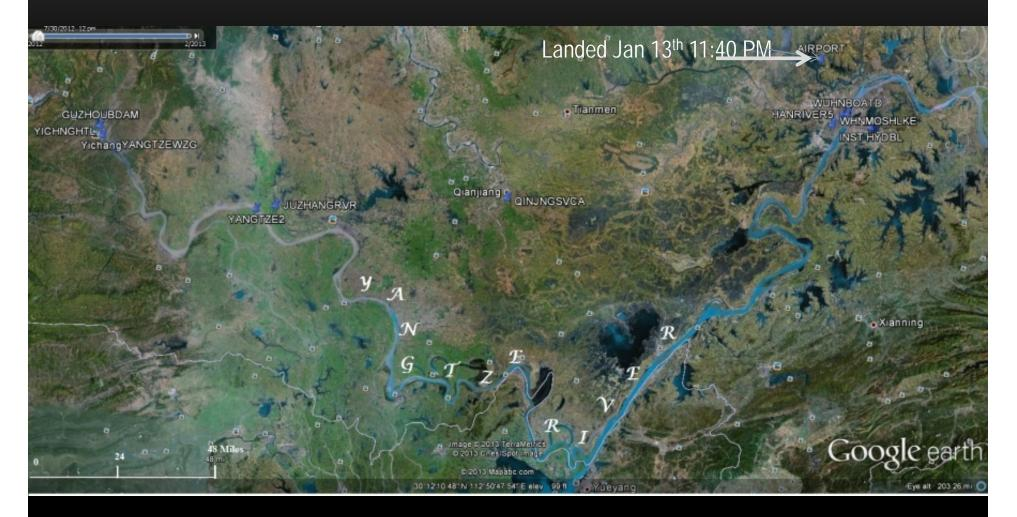
Yangtze River, China – Traveled Upstream along the River from Wuhan City to 3-Gorges Dam Area Monitored Wtater Quality at various points, marked by GPS (Global Positioning System) as shown on the Map above



D-Jiao Dam – S. of 3 Gorges Dam – With Lock Gates

Yangtze River, China – Traveled Upstream along the River from Wuhan City to 3-Gorges Dam Area

3-Gorges Dam - restricted area - High Fees, visited the old Dam , Djiao, with Lock Gates, South of the 3-Gorges



Yangtze River, China – Traveled Upstream along the River from Wuhan City to 3-Gorges Dam Area Monitored Wtater Quality at various points, marked by GPS (Global Positioning System) as shown on the Map above

5

Flew over Alaska


























Wuhan Park after sunset





Driving through Wuhan City on way to 3 Gorges Dam


















Checked the water quality of JuZhang River , a Tributary of Yangtze River

CHINA, PHILIPPINES, & INDIA -Rívers and More ín PICTURES/STORIES Mao Zhing and Zhao Hong







Tough Spot



Tan Jiang, 9 yrs


























Research on Protection of Finless Porpoise (River Dolphins)

Porpoises (River Dolphins) are approaching extinction – only 1000 remaining



Subijoy Dutta and Zhigang Mei At Institute Of Hydrobiology







Yangtze River Workshop at a Local University

與會者列表 - 里弗斯在中國的世界工廠 2013年1月19日

Participants - Rivers of the World workshop Wuhan City, China January 19, 2013



ROW基金會 - 中國計劃2013年 ROW Foundation – China Program 2013 http://rowfoundation.org

Rivers of the World Primary Objective:

Efforts to Cleanup/ Protect highly polluted Rivers in

∜US

- India
- China
- Philippines
- Nepal
- Bangladesh
- S. America
- ♦ Africa,
- Europe, and
- Other Parts





Drain discharging into Yangtze River in Wuhan City

世界研討會的參加者 - 里弗斯 Participants - Rivers of the World workshop



世界研討會的參加者 - 里弗斯 Participants - Rivers of the World workshop



世界研討會的參加者 - 里弗斯 Jan 19, 2013 Participants - Rivers of the World workshop







世界研討會的參加者 - 里弗斯 Jan 19, 2013 ______Participants - Rivers of the World workshop













Philippines


Soogle Earth

<u>File Edit View Tools Add H</u>elp

Q 🔲 🙀 🖉 🕹 🥪 🔿 🖉 🚊 🖉 📃 🖂 🔜 📧

Share - subijoy@gmail.com

00






















Mayor Jed Mabilog

















GBP - Energy




















Soogle Earth

INDIA

AGRA AREA, UP, INDIA - Yamuna River and Drains





CHINA, PHILIPPINES, & INDIA -Amipur – S. of Denn. Rivers and More in PICTURES/STORIES

Soogle Earth

$\underline{\underline{F}} ile \quad \underline{\underline{F}} dit \quad \underline{\underline{V}} iew \quad \underline{\underline{T}} ools \quad \underline{\underline{A}} dd \quad \underline{\underline{H}} elp$

as 🗸 🔍 🔲 🛠 🖉 🍼 🖉 🌌 🧟 📗 🖂 🚢 🕷



New Delhi



CHINA, PHILIPPINES, & INDIA -Rivers and More in PICTURES/STORIES New Delhi Industrial waste discharged to the Yamuna River near Amipur

New Delhi

Soogle Earth


<u>File Edit View Tools Add H</u>elp

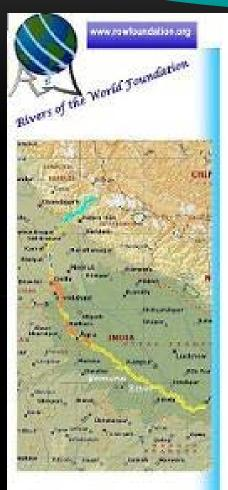
bahamas 🗸 🔍 📋 🛠 🖉 🖓 🖉 🖉 🖉 🖉 🖉 📓



0

CHINA, PHILIPPINES, & INDIA -~40 Km south of New Dennier and More in PICTURES/STORIES





New Delhi

Fakir Mohan Foundation 8-204. Kenwood Tower, Charmwood village, Surajound Road, Farklatiad-121009. Haryana


Reviving the Yamuna River

Water Quality Data

- Analyze gathered data, Check trends, Data gaps
- Depict clearly the segments of major concerns
- Arrange discussion with communities
- Launch a local community awareness program
- · Develop plan for remediation of a few drains
- · Arrange small lecal workshops and training
- Coordinate with DJB and other agencies.
- Create Riverkeeper/Nodi Prohari' volunteers
- Parallel Steps for the Daya Raver (Odisha) follow up actions by Fakir Mohan Foundation



Fakir Mohan Foundation & Rivers of the World Foundation Jonhad: 6 press



Date: Monday, Nov. 28, 2011

Time: 2:30-6:30 PM



Reviving the Yamuna River

Locations

Conference Room, National Foundation for India, Core 4-A , upper ground foor, India Habitat Centre, Lochi Rd, New Delhi 110003, Pb: 2463-2001

India habitat Center



New Delhi



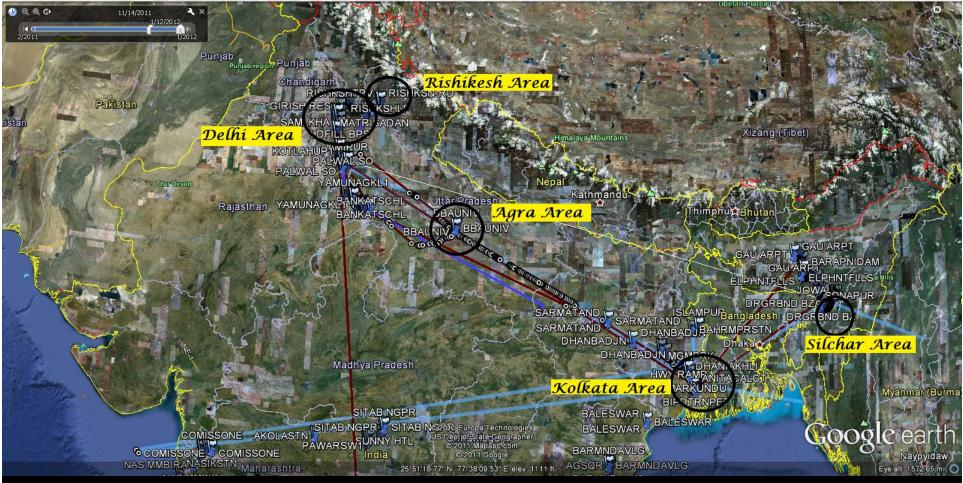
Reviving the Vamuna Rive

> Reviving the Jamuna River

Google Earth

<u>File Edit View</u> Jools <u>A</u>dd <u>H</u>elp

vahamas 🔹 🔍 🔲 🦎 🖉 🎸 🐨 🚳 🚢 🤐 📗 🖂 📇 🛤



0

Agra Area




Constructed Wetland System Installed – suggested <u>~8 years ago</u>



Agra Area



Agra Area



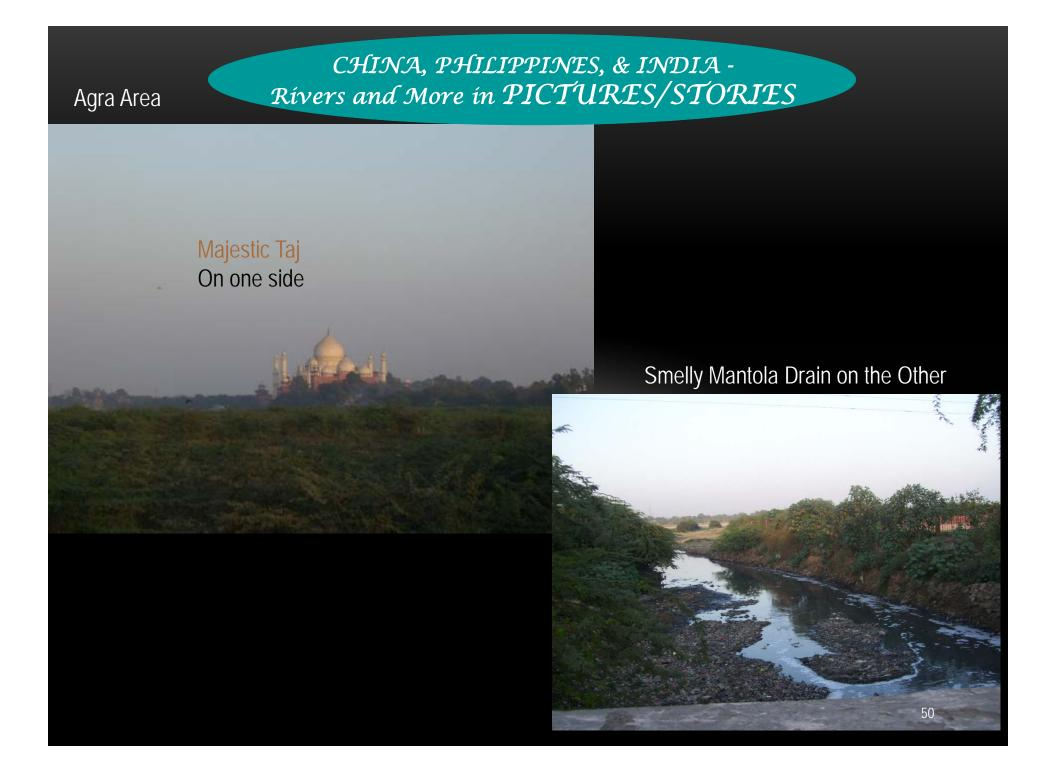
Agra Area

Groundwater Recharge using Rainwater



Agra Area





Mr. Janoo - District Forest Officer

Ms. Geeta - NGO

Agra Area

Subijoy Dutta

Shravan Kumar - NGO

> Mr. Raman - Court Appointed Monitor for Yamuna River

Agra Area







New Delhi






CHINA, PHILIPPINES, & INDIA -Rishikesh Area Rivers and More in PICTURES/STORIES

Nephiew Volunteered – Said "...I love my country"





CHINA, PHILIPPINES, & INDIA -Rishikesh Area Rivers and More in PICTURES/STORIES



Swami Amritarupananda 27 years in Rishikesh



Volunteer from Australia



Rishikesh Area

Google Earth

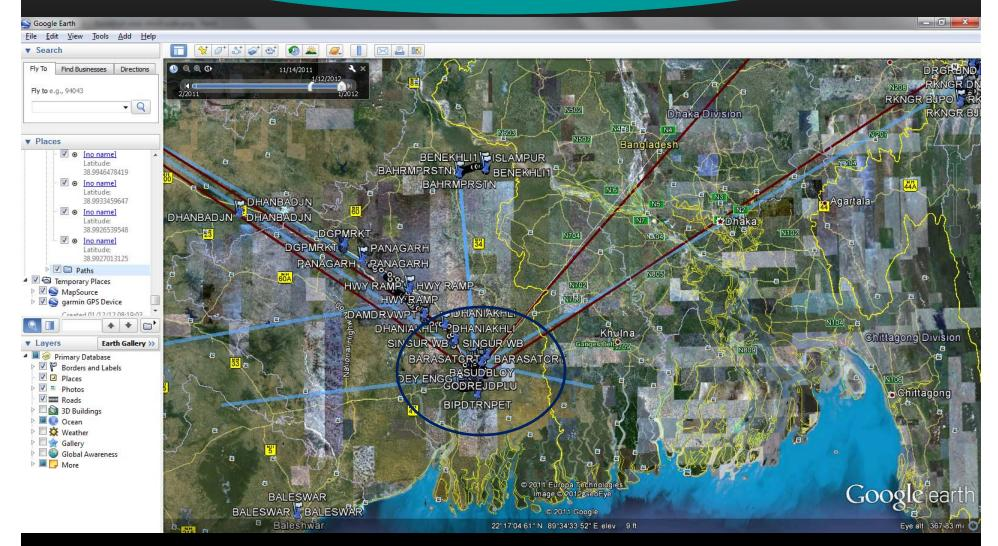
<u>File Edit View Tools Add H</u>elp

pahamas 🔹 🔍 📋 🦎 🖉 🏷 🏹 🥥 🛎 🥥 📗 🖂 📇 🛤



0

Kolkata Area




Kolkata Area











Kolkata Area



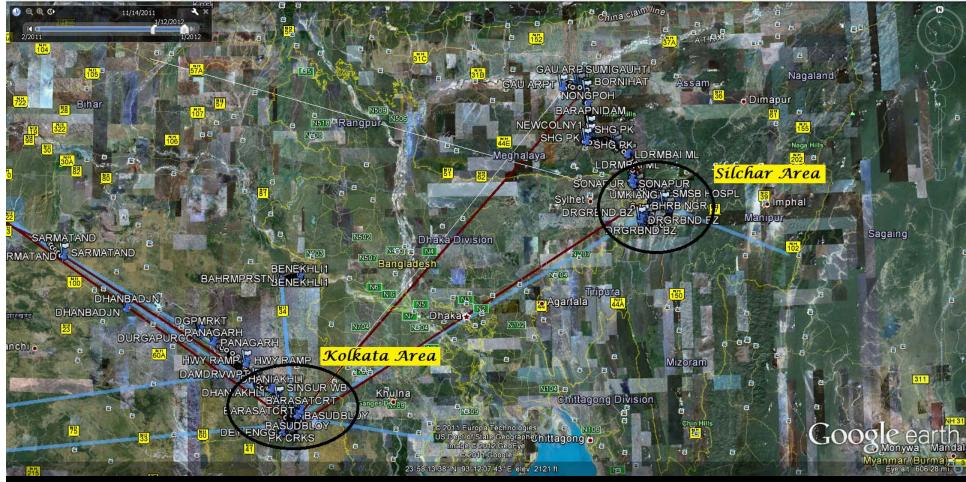




Soogle Earth

<u>File Edit View Tools Add H</u>elp

pahamas 🗸 🔍 🔲 🛠 🖉 🖓 🏹 🐼 🚳 🛎 🧟 📗 🖂 📇 📧



Silchar Area -Barak river WQ monitoring







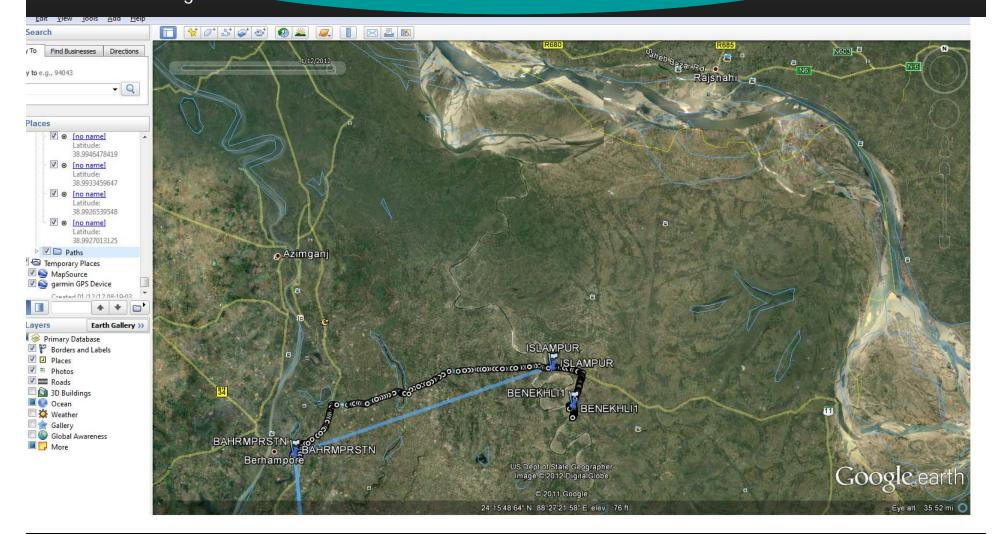
W. C. J.







CHINA, PHILIPPINES, & INDIA -Benekhali Village Rivers and More in PICTURES/STORIES












Benekhali Village







Benekhali Village

magery Date: 5/3/2004

2004

Soogle Earth

<u>File Edit View Tools Add Help</u> 🔲 🛠 🖉 🚭 🌒 🛎 🔍 📗 🖂 🔜 🚳 Search 0 9 9 9 Fly To Find Businesses Directions Fly to e.g., 94043 - Q Places Ino name BENEKHLI1 Latitude: 38.9946478419 EKHL11 Clerco Cro oo (Cle on moule ✓ ⊙ [no name] Latitude: 38.9933459647 ✓ ⊙ [no name] Latitude: 38,9926539548 ✓ ● [no name] Ore Boro Bore Branch Such Latitude: 38.9927013125 V D Paths ▲ 🔽 🔄 Temporary Places MapSource Image: Second Created 01/12/12 08:10:02 * * 🖃 Layers Earth Gallery >> 🔺 🔳 🥪 Primary Database Borders and Labels Places V Photos 0000 Roads D 3D Buildings Ccean 🖻 🗮 🔆 Weather Gallery Global Awareness 🕨 🔲 🗾 More

@2011 Google 6 24*07*10.68" N 88*29*18.63" E elev 63 ft - 0 ×

CHINA, PHILIPPINES, & INDIA -Benekhali Village Rivers and More in PICTURES/STORIES

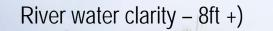




CHINA, PHILIPPINES, & INDIA -Benekhali Village Rivers and More in PICTURES/STORIES















You may send Questions/comments to

Rowfoundation@verizon.net OR Subijoy@verizon.net Please visit www.rowfoundation.org

To join as a member – please complete the form at the link below:

http://www.rowforum_ation.org/content/row/membership-form-Rivers-of-the